MICHIGAN STATE UNIVERSITY

Beta Presentation Wildfire Risks Forecasting Tool

The Capstone Experience

Team Anthropocene Institute

Jingxian Chen
Andrew Haas
Andrew McDonald
Ben Miller
Jamie Schmidt
Nathan Woods

Department of Computer Science and Engineering
Michigan State University

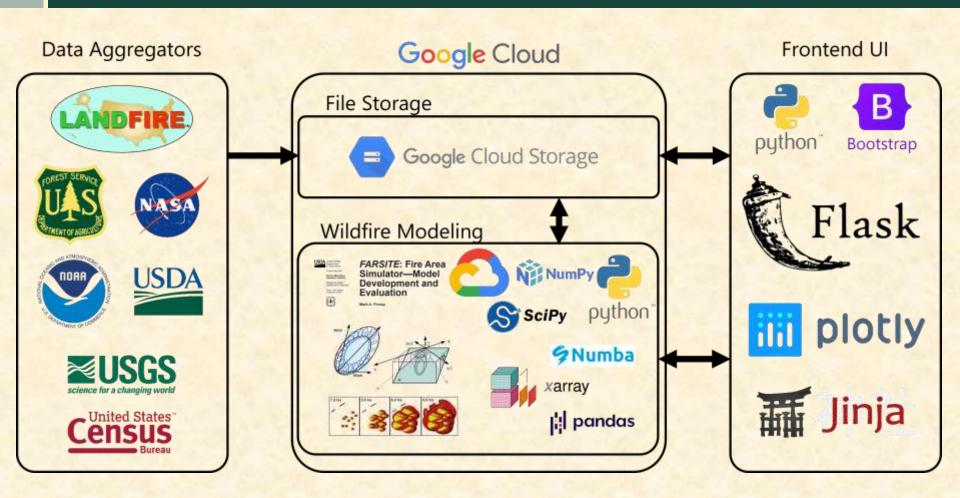
Spring 2022



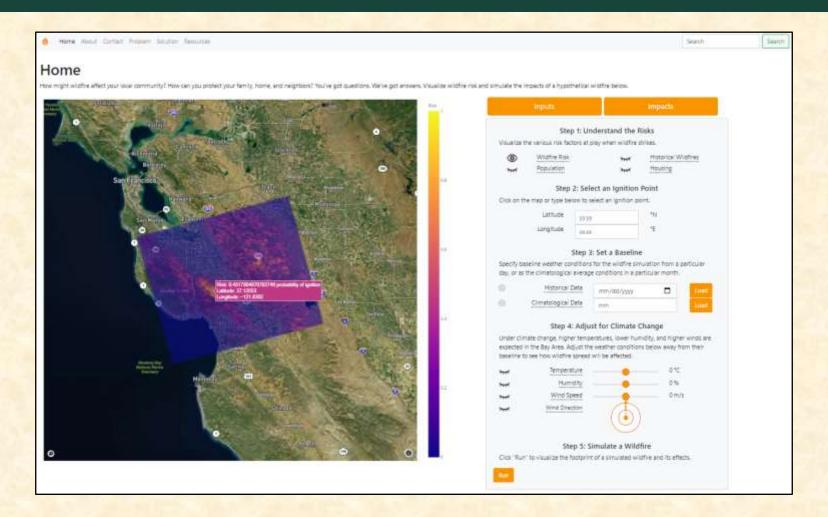
Project Overview

- Wildfires in San Francisco's Bay Area threaten lives, property and the environment
- Public understanding of wildfire risk lags wildfire & climate science
- We have created an intuitive web app to simulate wildfires and predict their impacts
 - Accessible from any internet-connected computer, phone, or tablet
 - Modern, minimalist, intuitive

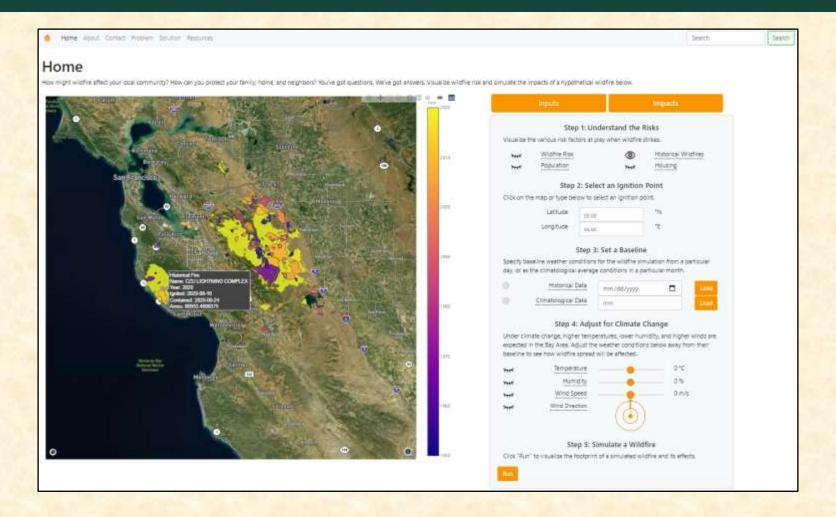
System Architecture



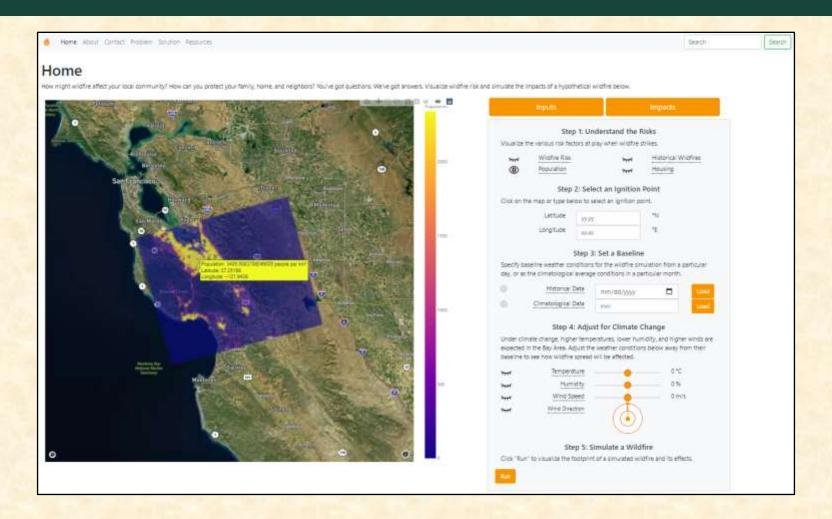
Inputs > Wildfire Risk Visualization



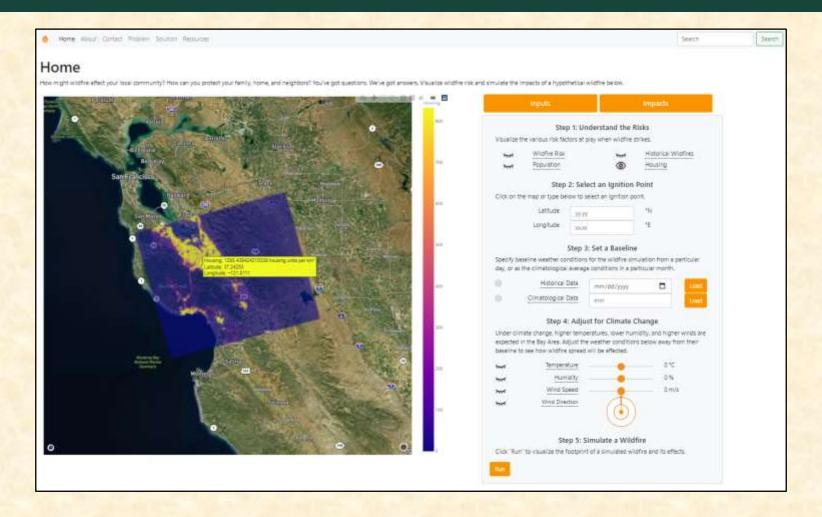
Inputs > Historical Wildfires Visualization



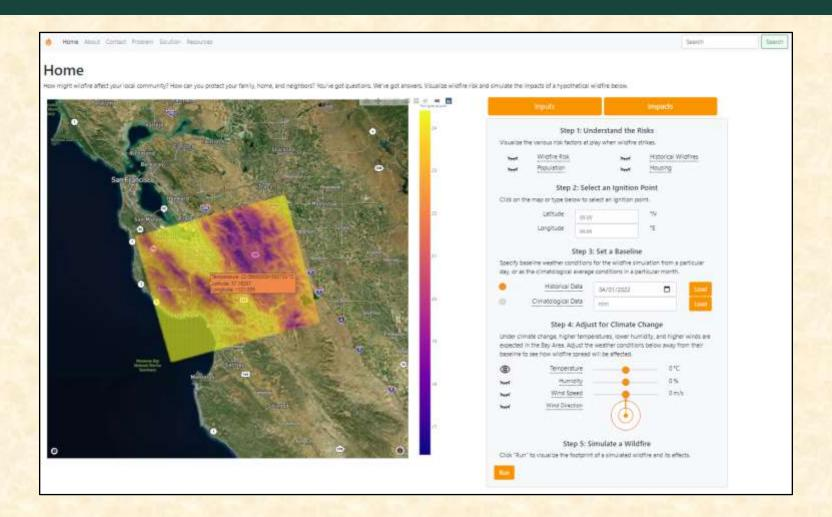
Inputs > Population Density Visualization



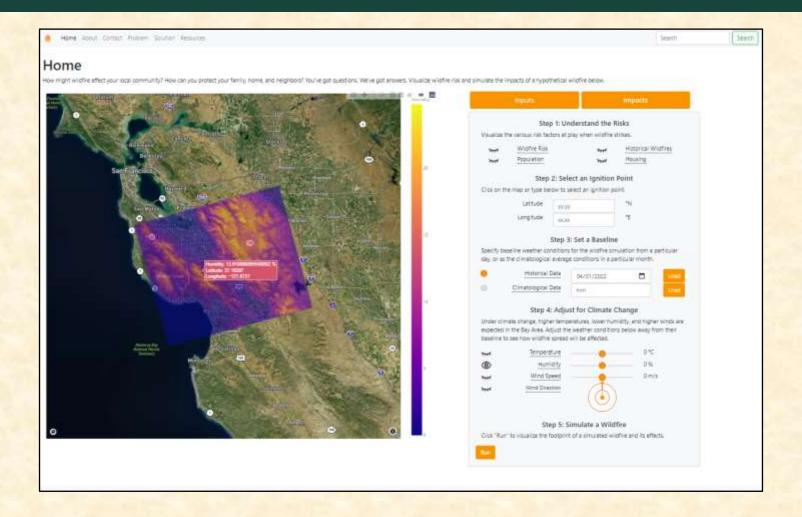
Inputs > Housing Density Visualization



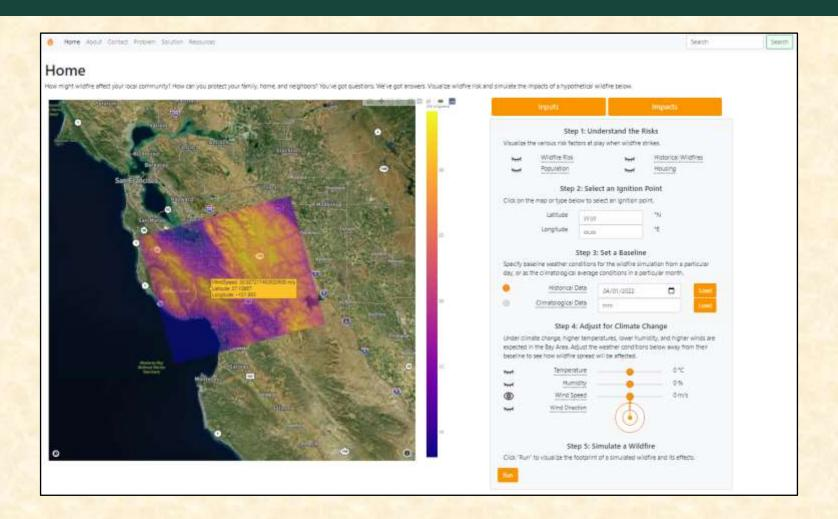
Inputs > Temperature Visualization



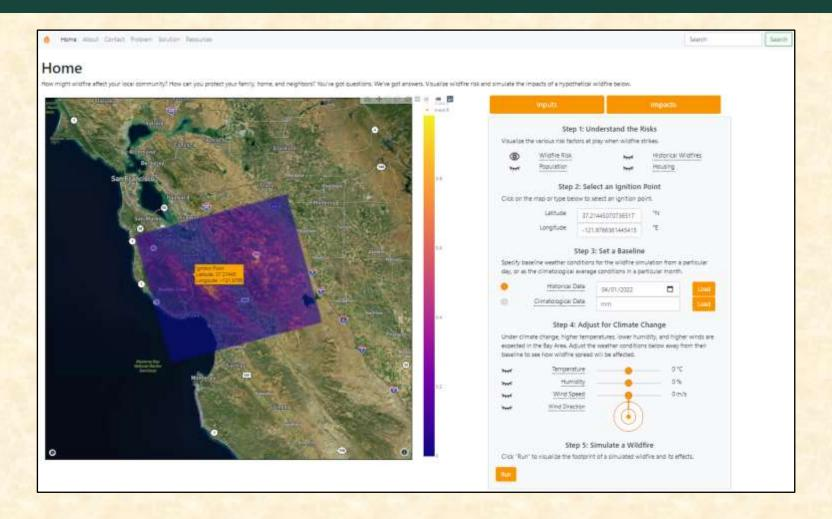
Inputs > Humidity Visualization



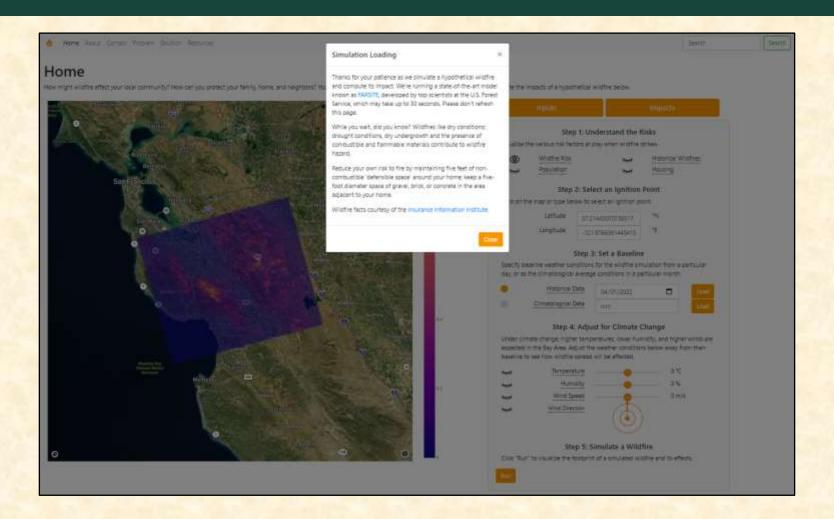
Inputs > Wind Speed Visualization



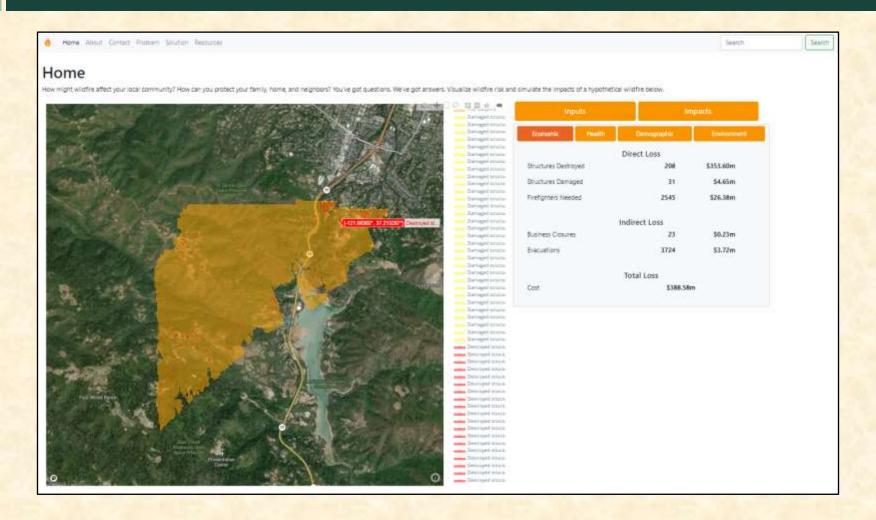
Inputs > Ignition Point Selection



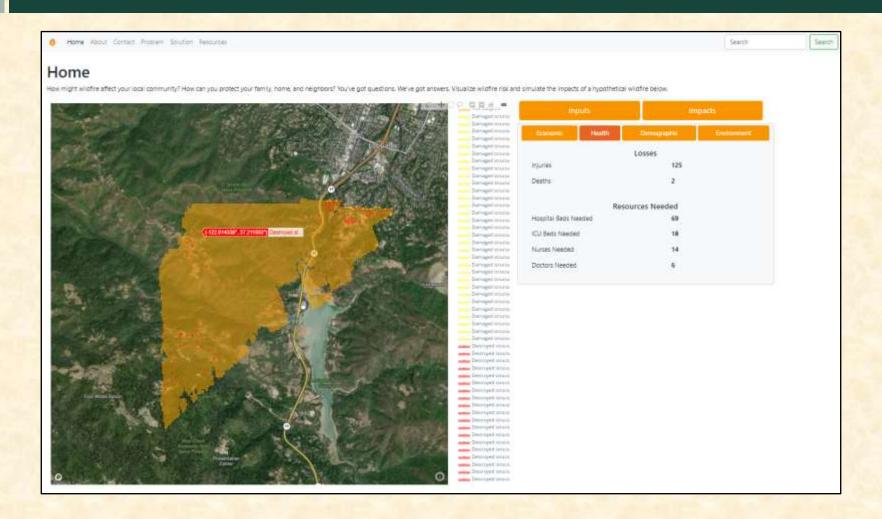
Inputs > Loading Facts & Prevention



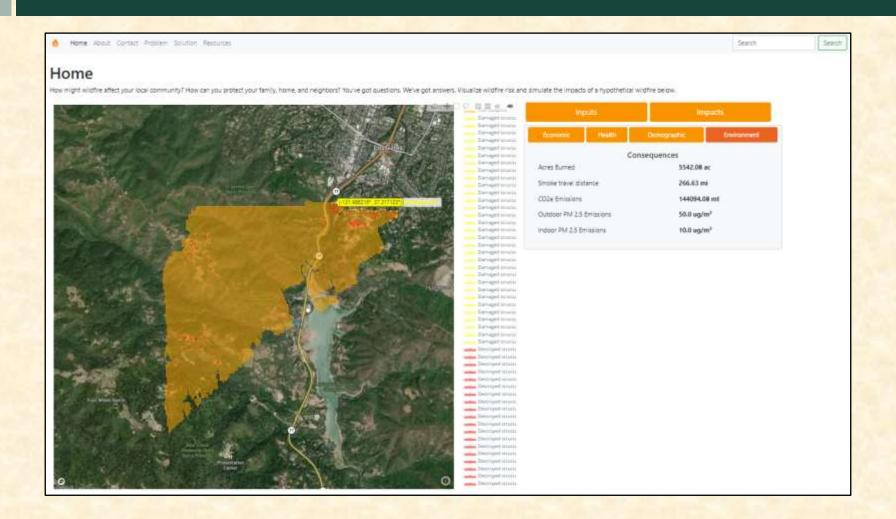
Impacts > Economic



Impacts > Health



Impacts > Environment



What's left to do?

- Features
 - Full historical weather and climate normals integration
- Stretch Goals
 - Integrating spot fire in the simulator
 - Expand demographic calculations with census data
 - Time-stepping burn playback
- Other Tasks
 - About, Contact, Problem, Solution, Resources pages
 - Expand unit testing and CI/CD pipeline
 - Continued UI improvements



Questions?

