MICHIGAN STATE UNIVERSITY

Project Plan Office Navigation Using Augmented Reality

The Capstone Experience

Team Herman Miller

Stefan Zhang
John Riley
Zhenru Wang
Matthew Rhodes
Aaron Eshleman

Department of Computer Science and Engineering Michigan State University

Spring 2019



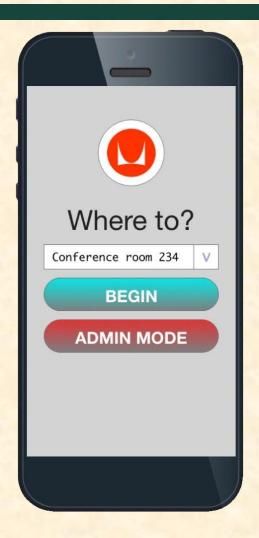
Functional Specifications

- iOS Application
- Indoor Navigation of Large Complex Buildings
 - Administrator configures environments
 - Users follow turn-by-turn instructions
- Utilize Augmented Reality for localization and navigation

Design Specifications

- Administrator Mode
 - Configuration of places and routes
 - Version control
- User Mode
 - Navigate from place to place
 - Self-healing functionality

Screen Mockup: Home Screen




Screen Mockup: User Mode Dashboard




Screen Mockup: User Mode Localization





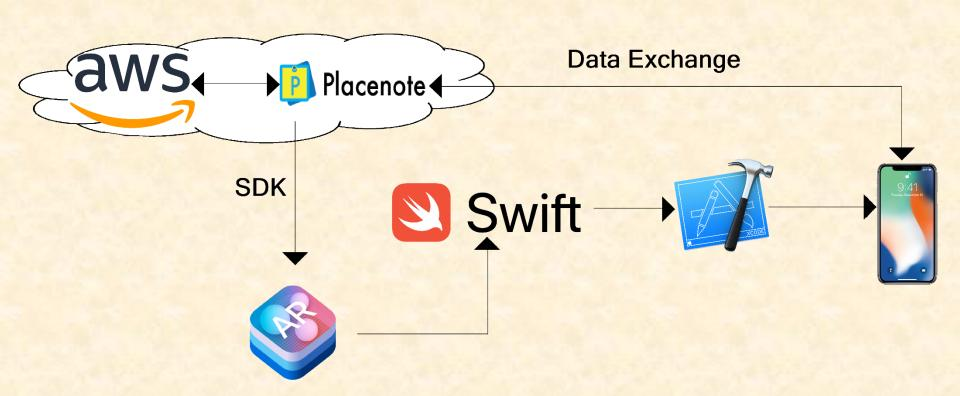
Screen Mockup: Administrator Mode



Technical Specifications

- Development Software
 - Xcode: IDE
 - ARKit: Library for AR function calls
 - Placenote: Third party SDK for extended functionality
 - Pods: Integrate third party SDK to Xcode
- Server-Side Software
 - Placenote: Cloud storage
 - Amazon SageMaker: Machine Learning

System Architecture



System Components

- Hardware Platforms
 - Apple device with A9 core and above
 - iMac Pro
- Software Platforms / Technologies
 - iOS 12 and above
 - Swift and ARKit
 - macOS

Risks

- Placenote Map Size Limitations
 - Databases only handle maps of up to 2000 sq. ft and they do not have a built-in system to connect maps to each other.
 - Working on connecting multiple small maps locally.
- Machine Learning Data for Self-Healing
 - This data is not readily available and would have to be generated through use of app.
 - The data gathering will be through video. Training could be done by Amazon SageMaker to train and deploy machine learning model.
- iPhone Hardware Limitations
 - iPhone hardware only allows for AR detection of up to 4m in front of camera. This will limit feature detection capabilities.
 - Prompt all users to avoid open areas all the time.
- Choosing Long Lasting Feature Points
 - Uncertainty of recognizing constantly changing places or routes.
 - Direct administrator to map more concrete feature points.



Questions?

