# MICHIGAN STATE UNIVERSITY

### Beta Presentation Mobile Avionics Satellite Imagery

The Capstone Experience

Team GE Aviation

Mateus Braga Andrew Matteson Zachary Pepin

Department of Computer Science and Engineering
Michigan State University

Fall 2012

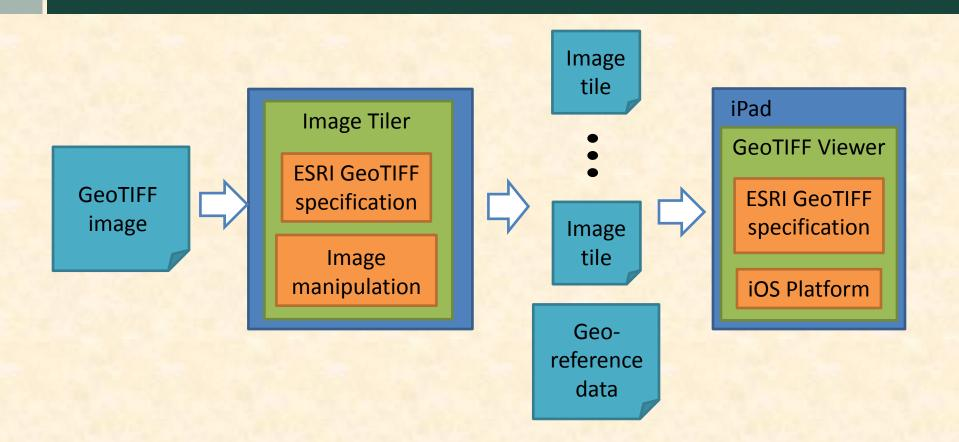


#### **Project Overview**

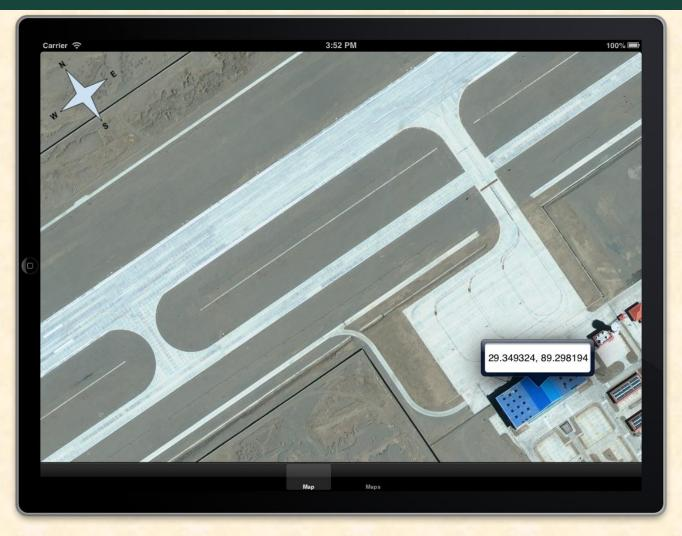
- Functionalities
  - Display ultra-high resolution satellite imagery
  - For use as a secondary source of information for pilots
  - On the Apple iPad
- Features
  - Intuitive, easy to use interface
  - Fast manipulation of images
- Technologies
  - Apple iOS SDK, C, Objective-C
  - GeoTIFF image specification



#### System Architecture



## **Displaying Coordinates**

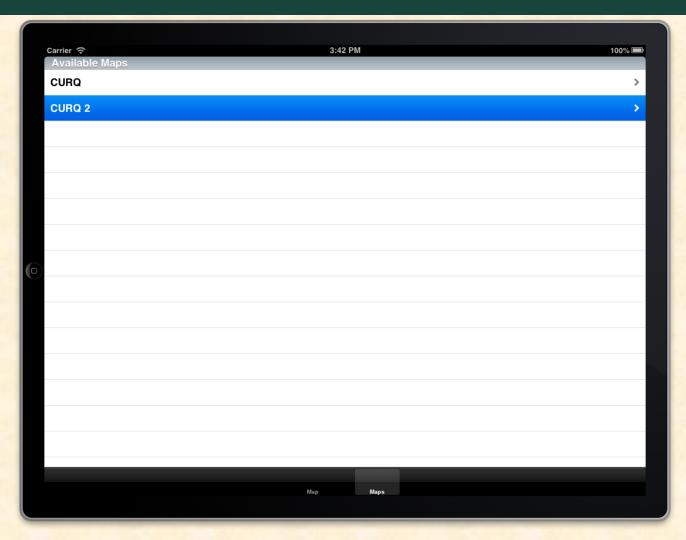




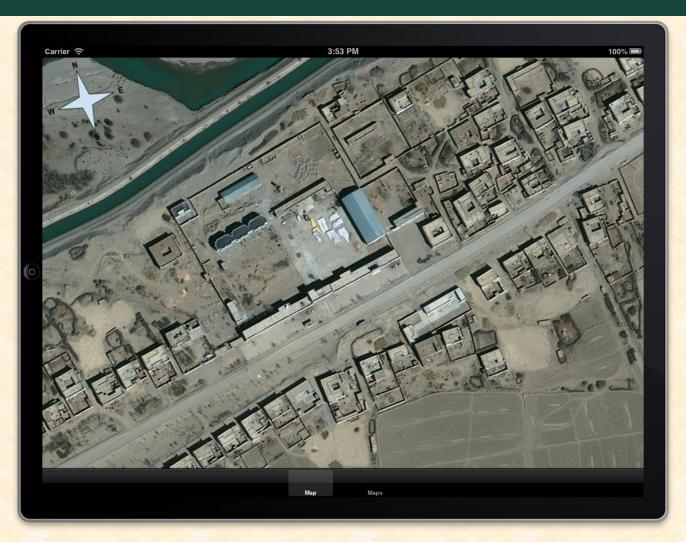
# Full Image



## Map Selection



#### Random Location



#### What's left to do?

- Project Video
- UI Refinement
- Bug Testing